# Crash Analysis Studio

Session 11: Denver, Colorado

November 21, 2023



# Today's Panelists

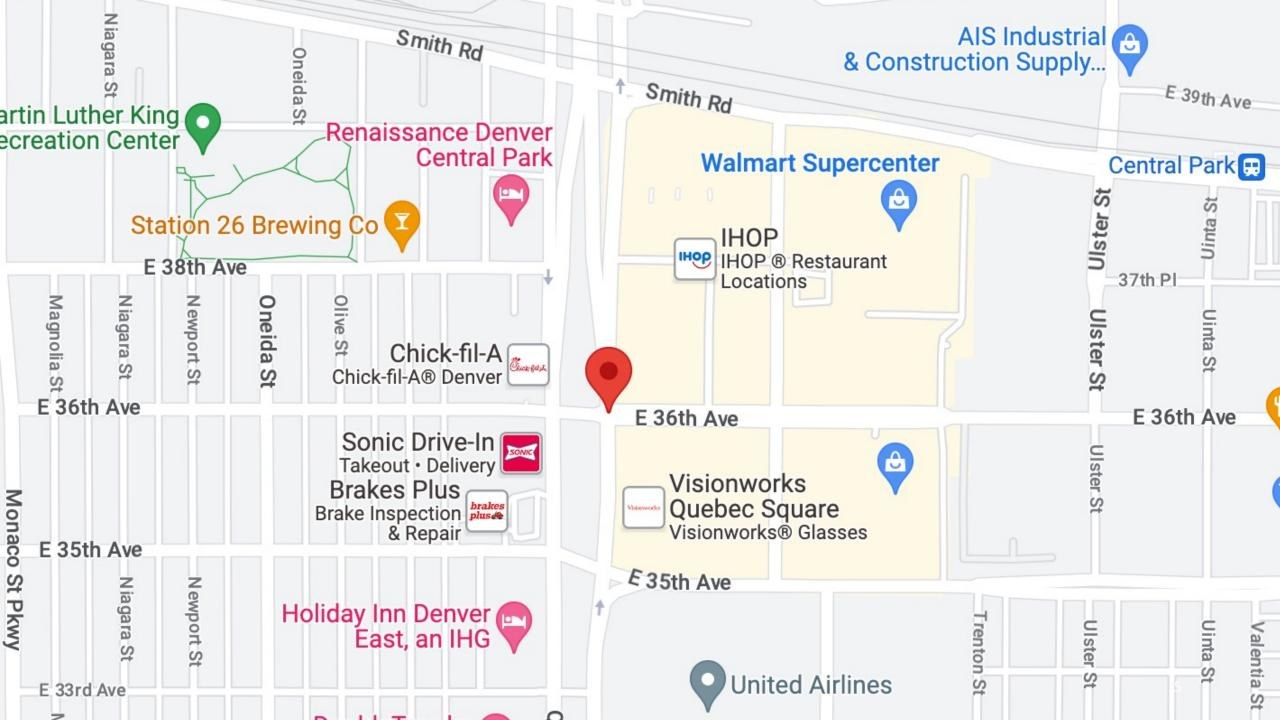
Adam Spiker
Chris Harlan
Nam Henderson
Chuck Marohn

#### Crash Information

- 60-year-old Gregory Robinson was crossing the street at North Quebec Street and East 36th Avenue when he was struck and killed by a motorist.
- The crash occurred at 10pm on July 3, 2022
  - Robinson was pronounced dead on the scene at 10:11pm
  - Cause of death was listed as multiple blunt force injuries
- The crash report and weather reports tell us it was cloudy weather with temperatures in the low 70s that evening

#### Crash Information

- Our local expert Chris Harlan confirmed the speed limit on Quebec Street is
   45 miles per hour (mph) and the limit on 36th Avenue is 30 mph
- The motorist was driving a black SUV and, according to the police report, was issued a Unified Summons and Complaint (US&C) on scene for:
  - Careless Driving Resulting in Death
  - Driving a Motor Vehicle when License was Restrained
  - No Proof of Insurance
- The police report states there was at least one witness at the scene who heard the crash before first responders (considered other witnesses) arrived



#### Crash Details

- Damage to the vehicle and airbag deployment indicated this was a high-speed collision
- The motorist reported to be traveling between 45 and 50 mph
- Detective Bienemann conducted a HGN Field Sobriety Test with the motorist and declared they did not appear to be intoxicated or impaired

#### **Overall Site Conditions**

- North Quebec Street is a roadway that used to be the primary approach to the Stapleton airport, which closed in 1995.
  - North Quebec Street has 5 northbound through traffic lanes, with the one on the far right ending shortly after this intersection
  - North Quebec Street facilitates access to Interstate 70, Interstate 270, and state highway 35.
- There are signals present at the north, east, and west sides of the intersection; the south side has a stop bar and a "Stop Here on Red" sign
- There are marked crosswalks on all four legs of the intersection



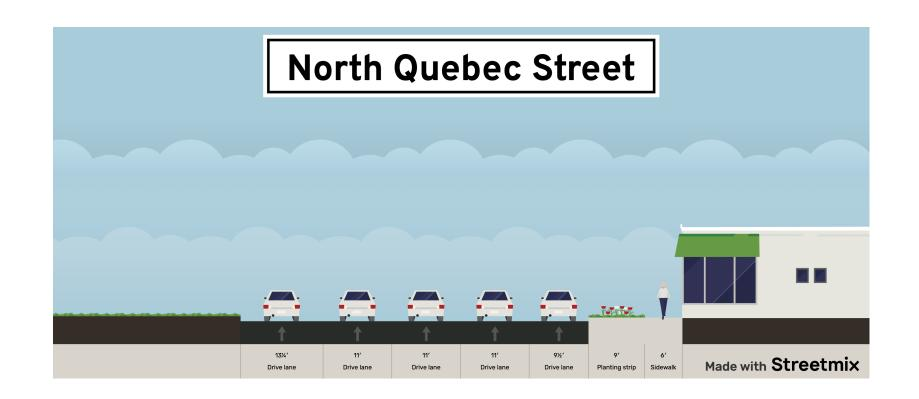












5 Northbound Lanes

Left-most: 13.25'

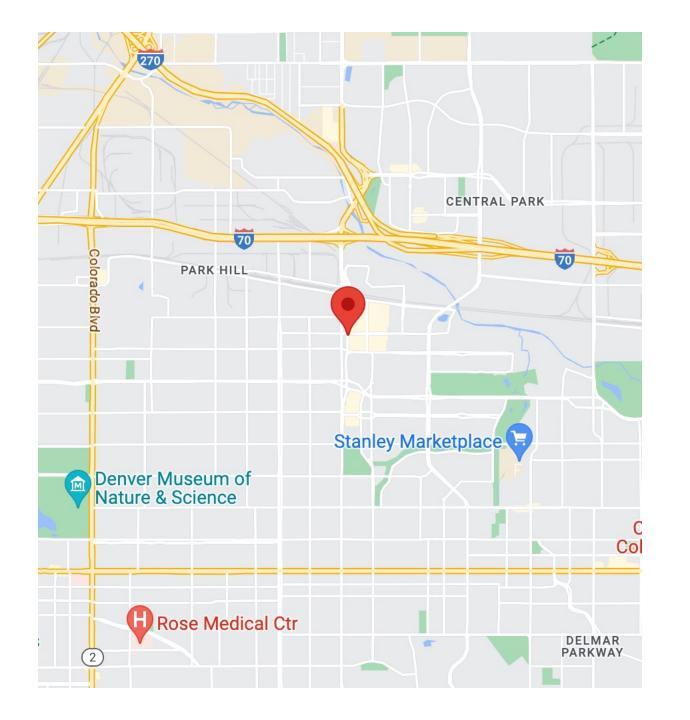
Middle Three: 11' each

Far-right: 9.5' - ends 700' beyond intersection

#### **Overall Site Conditions**

- Sub-Urban Development Pattern with Residential and Commercial Properties
- Utility to access two major interstates (70 & 270) and State Highway
   35 to the north

- Proximity to Colorado Boulevard (State Highway 2) to the west, and U.S. Route 40 to the south
- Nearby multiple hotels, the Central Park neighborhood, various retail establishments, a public library, and plenty of homes

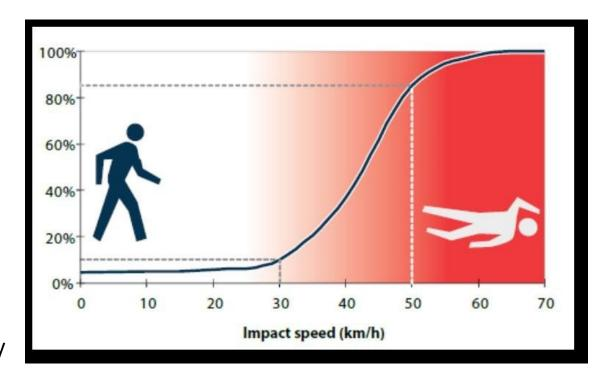


#### **Overall Site Conditions**

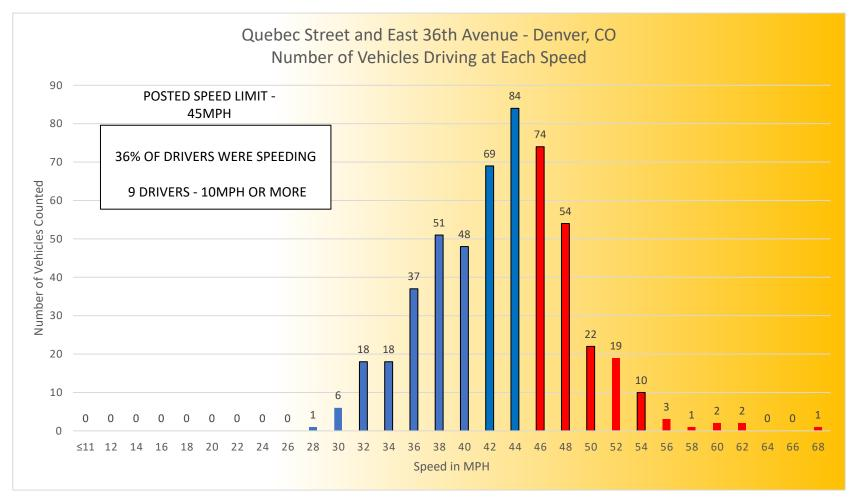
 Preliminary Speed Study indicates significant number of automobiles traveling at fatal speeds

The effects of higher speed limits on traffic fatalities in the United States, 1993–2017.

-Insurance Institute for Highway Safety



## Speed Data



\*85<sup>th</sup> percentile speed = 48 MPH 520 cars tracked

## Acknowledgements & Special Thanks

- Our Panelists Adam Spiker, Chris Harlan, Nam Henderson and Chuck Marohn
- Our nominator, Ed Callahan
- Montana Gau, Lawrence Brogan, Sam, and other Denver community members, colleagues, and friends who have assisted in the past several months
- Strong Towns Staff